Paso del Norte Watershed Council Executive Committee Meeting 07/01/011:

PdNWC Website, Data, and Web Mapping Updates

Zach L. Edwards
GIS Coordinator
Spatial Applications Research Center
NMSU Geography





Overview of Updates/Improvements/Migration

- Where are we on the primary PdNWC website?
- Where are we on the Coordinated Database and GIS Data Download website?
- Where are we on data updates/improvements up for download?
- Where are we on the IMS to ArcGIS Server 10.x migration?
- Where are we on the ArcGIS Server Web Mapping Application (WMA) creation and development?
- What work is expected to be incorporated in the future?



PdNWC Website Updates

- Routine updates provided by council members
 - Meeting Minutes, Meeting Announcements, Informational PDFs, Upcoming Events, New Logo (and link), Library Page, What's Happening Page, etc.
- Improvements I've made both behind the scenes and those seen on the site (http://www.pdnwc.org):
 - Fixed all broken links
 - Added a counter
 - Cleaned up some poorly written html code



Coordinated Database and GIS Data Download Website

- Improvements I've made both behind the scenes and those seen on the <u>site</u>:
 - Migrated from old look to the primary PDNWC website look (template) including the new logo
 - New RG photo
 - Fixed broken links
 - Changed language in text from IMS to ArcGIS Server WMA
 - Updated links to point to the new WMA on the right and bottom of the website
 - Cleaned up some poorly written html code
 - Migrated researched reports into word documents



Data Updates/Improvements

- Updated DEM from 90m to 30m resolution for the PdNWC region
- Updated the Hillshade from 90m to 30m resolution for the PdNWC region
- Added the NHD Water Bodies & NHD Water Area datasets for the PdNWC region
- All new datasets have updated metadata and image samples



IMS to ArcGIS Server 10.x Migration

- The IMS to ArcGIS Server Web Mapping Application (WMA) migration has been completed
 - This required substantial behind the scenes processes including: (1) Copying a lot of data from the WRRI server to the SpARC server, (2) Rebuilding and optimizing the map document containing the data, (3) Installing the new version (10.x) of ArcGIS Server and all it's components, (4) Installing the new version (10.0) of Microsoft Visual Studio, (5) Creating an ArcGIS Server map service from the optimized map document, and (6) Create a WMA containing the newly created map service.

ArcGIS Server

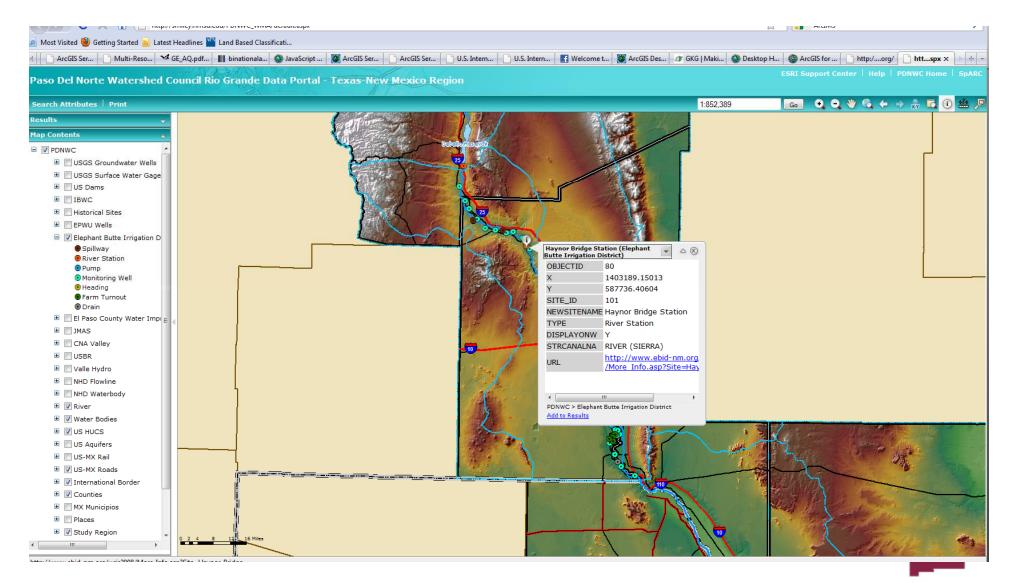
ESRI. 2011

 The IMS is still functional on WRRI's server for legacy purposes

Legacy IMS Site on WRRI's Server



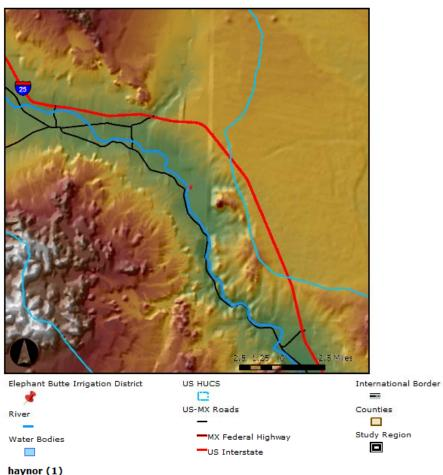
ArcGIS Server Web Mapping Application (WMA) Development



ArcGIS Server Web Mapping Application (WMA) Development -

Print Function EBID Haynor Station

EBID Haynor Station

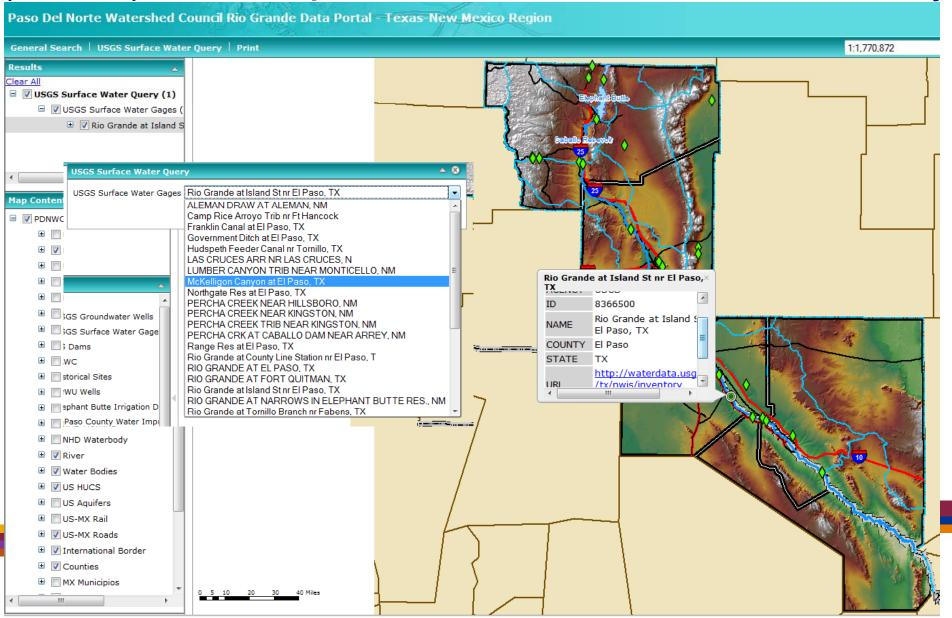




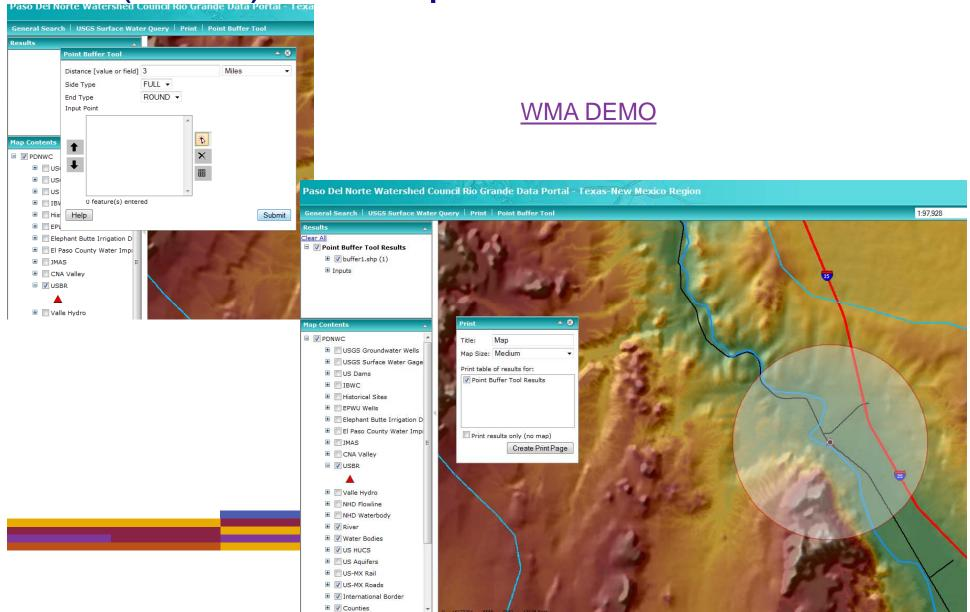
Elephant Butte Irrigation District (1) OBJECTID Shape SITEID NEWSITENAM DISPLAYONW STRCANALNA URL |Point | 1403189,15013|587736,40604|101 | Havnor Bridge Station|River Station|Y RIVER (SIERRA) http://www.ebid-nm.org/wris2008/More_Info.asp?Site=Havnor_Bridge



ArcGIS Server Web Mapping Application (WMA) Development – USGS Custom Query



ArcGIS Server Web Mapping Application (WMA) Development – Point Buffer



Next Steps/Future Work

- EBID to be acquired from Phil
- Gaging data to be acquired from Ping
- US Riparian/<u>Vegetation vector data</u> to be incorporated
- USGS gage data → waiting on confirmation from USGS on any updates/changes
- Repackage all data into one file geodatabase for download



Final Comments

- No Cost Extension until 09/30/2011
- What about the NLCD developed impervious surface?
- What about land ownership?
- Any other data needs?
- Any ideas/comments on WMA?



Vegetation NM & TX Generated from Landsat MSS and Ground Survey

PERIMETER	OBJECTID	VEGCOVER	CODE	ACR
82562.1199914	663	Crops	44	30
54577.3671394	658	Mesquite-Sandsage Shrub	14	29
50528.9972491	656	Tobosa-Black Grama Grassland	1	23
334971.647335	652	Mesquite-Sandsage Shrub	14	464
1065865.54906	649	Tobosa-Black Grama Grassland	1	2091
73106.7643142	650	Crops	44	46
143065.789712	651	Creosotebush-Lechugilla Shrub	7	16
86645.5557764	693	Urban	46	5-
21296.6637102	695	Crops	44	
215355.001503	745	Crops	44	93
535133.896332	782	Creosotebush-Lechugilla Shrub	7	23
73913.2383023	793	Gray Oak-Pinyon Pine-Alligator Juniper Parks/Woods	29	23
59792.9856884	805	Creosotebush-Lechugilla Shrub	7	19
34717.4823363	814	Tobosa-Black Grama Grassland	1	13
81409.4840485	827	Mesquite-Sandsage Shrub	14	3(
27699.9098191	837	Creosotebush-Mesquite Shrub	8	4
104030.603778	842	Tobosa-Black Grama Grassland	1	2
60441.0667006	850	Creosotebush-Mesquite Shrub	8	1:
65797.4362174	851	Creosotebush-Mesquite Shrub	8	19
46322.7852507	867	Tobosa-Black Grama Grassland	1	15
30597.6658396	876	Tobosa-Black Grama Grassland	1	-
22426.3213417	872	Creosotebush-Mesquite Shrub	8	
43951.5962036	905	Creosotebush-Mesquite Shrub	8	
29287.7786467	919	-	8	
135694.870806	925	Creosotebush-Lechuqilla Shrub	7	79
47702.1810411	933	Gray Oak-Pinyon Pine-Alligator Juniper Parks/Woods	29	1
25718.2636978	939	Creosotebush-Mesquite Shrub	8	
77157.8626148	942		7	2
107459.599712	950	Creosotebush-Lechuqilla Shrub	7	1
34958.7702502	987	Tobosa-Black Grama Grassland	1	4
309960.381538	0	CHIHUAHUAN DESERT SCRUB	12	552
11471.9356767	0	PLAINS-MESA SAND SCRUB	14	-
95819.773151	0	CONIFEROUS AND MIXED WOODLAND	7	39
317480.055382	0	CONIFEROUS AND MIXED WOODLAND	7	16
260558.287427	0	CHIHUAHUAN DESERT SCRUB	12	284
270613.648342	0	CLOSED BASIN SCRUB	16	20
228644.097251	0	MONTANE CONIFEROUS FOREST	6	170
91821.7103315	0	DESERT GRASSLAND (ECOTONE)	11	5
49205.4877398	0	LAVA BEDS	2	11
724238.741	0	DESERT GRASSLAND (ECOTONE)	11	129
305836.074975	0	DESERT GRASSLAND (ECOTONE)	11	200
16473.7953944	0	CONFEROUS AND MIXED WOODLAND	7	
73121.7031132	0	CHIHUAHUAN DESERT SCRUB	12	33
204346.171716	0	DESERT GRASSLAND (ECOTONE)	11	7
68864.2214862	0	CLOSED BASIN SCRUB	16	50
19906.10529	0	URBAN, FARMLAND OR OPEN WATER	1	- 2
11000.10020		MONTHUE CONFERENCE CORECT		

